SAHARA AND SAHEL OBSERVATORY



OBSERVATOIRE DU SAHARA ET DU SAHEL

IULLEMEDEN, TAOUDENI-TANEZROUFT TRANSBOUNDARY AQUIFER SYSTEM

ATLAS OF WATER RESOURCES

TABLE OF CONTENTS

ACKNOWLEDGEMENTS

FOREWORD

THE IULLEMEDEN, TAOUDENI-TANEZRO TRANSBOUNDARY BASIN REGION

GROUNDWATER RESOURCES

THE CHALLENGES TO WATER RESOUR

MOBILIZATION OF RENEWABLE WATER ACCESS TO DRINKING WATER RISK OF GROUNDWATER DEGRADATION ACCESS TO SANITATION FACILITIES

OPPORTUNITIES FOR GROUNDWATER

AREAS OF HIGH POTENTIAL WATER AVAILABILITY GENERALLY HIGH QUALITY WATER RENEWABLE WATER RESOURCES PROTI

VARIABILITY

SUSTAINABLE MANAGEMENT OF THE RESOURCES

TRANSFERRING WATER WATER-ENERGY INTERACTION

NATIONAL COMMITMENTS

REFERENCES / OSS PUBLICATIONS

ABBREVIATIONS AND ACRONYMS

	5
	7
OUFT	10
	12
	13
CES	14
RESOURCES	16
	18
J	20
?	22
	24
	26
	32
ECTED AGAINST CLIMATE	33
REGION'S WATER	36
	38
	39
	41
	42
	44

ACKNOWLEDGEMENTS

This Atlas was published by the Sahara and Sahel Observatory, Tunis, Tunisia.

Publications Director

Khatim Kherraz, Executive Secretary of the Sahara and Sahel Observatory (OSS)

Technical Director

Abdel Kader Dodo, Water Program Coordinator

Maps

Mohamedou Sy, Louis Evence Zoungrana, Famara Mané, Mustapha Mimouni and Donia Msahel. The mapping products in this document have been produced and developed under the GICRESAIT project « Joint and Integrated Water Resources Management of the Iullemeden, Taoudeni-Tanezrouft Aquifer Systems and the Niger River ».

Production Team

Maxime Thibon, Mohammed Blinda, N'Deye Fatou Mar, Lilia Benzid and Olfa Othman

For reference purposes, this publication should be referred to as:

OSS (2017). « Atlas of the Water Resources of the Iullemeden, Taoudeni-Tanezrouft Aquifer System Countries - 1st edition» ; Joint and Integrated Water Resources Management of the Iullemeden, Taoudeni-Tanezrouft Aguifer Systems and the Niger River Project (GICRESAIT)

Copyright

This Atlas may be reproduced in whole or in part for the purpose of education, scientific research, studies and analyses for development actions, provided the source is acknowledged. OSS would appreciate receiving a copy of publications that use this document as a source. No part of this publication may be used for resale or any other commercial purpose or financial gain without the prior written permission of the Sahara and Sahel Observatory.

The GICRESAIT project was coordinated by OSS together with its national partners.

Sahara and Sahel Observatory © 2017 Iullemeden, Taoudeni-Tanezrouft Transboundary Aquifer Systems: Atlas of Water Resources\OSS. Imprimeries Réunies, Tunis : 2017 - 48 pages.

ISBN : 978-9938-933-05-5









Foreword

The study on the "Joint and Integrated Water Resources Management of the lullemeden, Taoudeni-Tanezrouft Aquifer Systems and the Niger River" (GICRESAIT) was funded by the Fonds Français pour l'Environnement Mondial/French Facility for Global Environment (FFEM) and the African Water Facility (AWF) and carried out by the Sahara and Sahel Observatory between 2010 and 2016.

It involved the seven basin-sharing countries (Algeria, Benin, Burkina Faso, Mali, Mauritania, Niger and Nigeria) and contributed to building up knowledge of the aquifer and a regional database that must continue to grow.

We are convinced that after more detailed investigation, the medium term result will be better-defined programmes and better-structured investments to satisfy the water needs of the people and the growth of sustainable agriculture capable of ensuring food security.

The idea of this Atlas arose from the OSS decision to develop its work as an observatory by providing the OSS countries with synthesized data that allowed for a global view of the region. Maps were designed and created based on the GICRESAIT study, national multisectoral studies, and regional and international documentation.

This atlas includes indicators connected to water resources, especially water availability, access to drinking water, sanitation, and vulnerability to climate change and pollution, which we felt were the most pertinent one. How paradoxical that the level of abstraction in a region with a mighty water potential is too slight to meet more than a very small part of the region's demand for water!

There is still a lot to be done, both in terms of acquiring knowledge and finetuning surveillance and in terms of integrated water resources management that is as sustainable and cost-efficient as possible.

Allow me to express wholeheartedly gratitude to the Fonds Français pour l'Environnement Mondial and the African Water Facility for their unwavering support for OSS. Without them, this Atlas could not have been successfully completed.

Khatim KHERRAZ Executive Secretary Sahara and Sahel Observatory

This Atlas was produced through the GICRESAIT project: « Joint and Integrated Water Resources Management of the Iullemeden, Taoudeni-Tanezrouft Aquifer Systems and the Niger River ».

8

The joint and integrated management of the region's water resources is a lever of development for the sub-region. The GICRESAIT project, funded by the AWF and FFEM (total amount of 1728 K€) was carried out by OSS from 2010 to 2016, with the participation of the seven GICRESAIT countries (Algeria, Benin, Burkina Faso, Mali, Mauritania, Niger and Nigeria).

The project made it possible to :

- > significantly improve the knowledge base of the water resources ;
- > identify zones with high groundwater potential;
- create a regional database ;
- > address several themes: hydrogeology, land cover, aquifer recharge, piezometry, vulnerability to climate change, aquifer pollution ;
- > provide for the adoption of a Memorandum of Understanding and a road map for the creation of a Consultation Mechanism for the joint management of shared groundwaters.

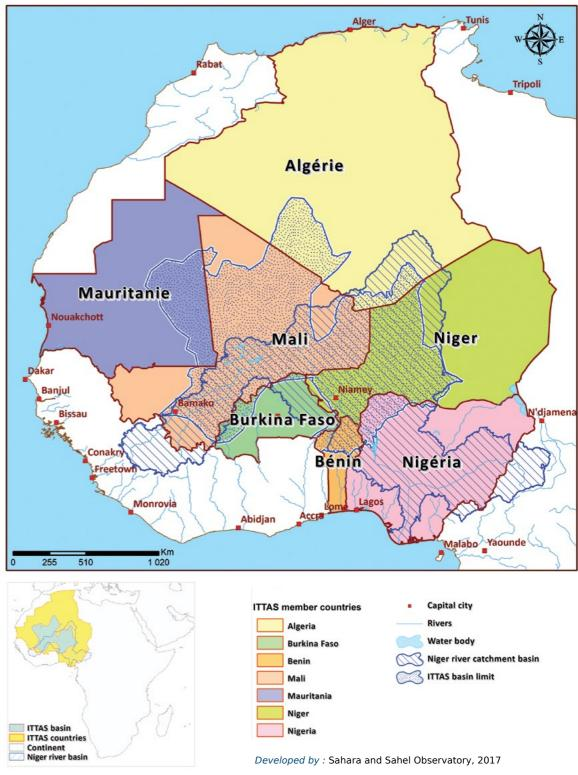
GENERAL CONTEXT

The Iullemeden, Taoudeni-Tanezrouft transboundary basin is shared by Algeria, Benin, Burkina Faso, Mali, Mauritania, Niger, and Nigeria. (Fig.1).

This sector includes parts of North Africa and West Africa and is subdivided into four zones :

- > the Sudanian zone with a Guinean climate and annual precipitation over 1200 mm;
- > the Sudano-Sahelian zone with a tropical climate and annual precipitation between700 and 1200 mm;
- > the Sahelian zone with a Sahelian climate and annual precipitation between 200 and 700 mm;
- > the sub-Saharan zone with a sub-desert climate and annual precipitation between 200 mm to under 50 mm.

Figure 1 GICRESAIT project study area



er countries		Capital city
a		Rivers
na Faso		Water body
	C	Niger river catchment basin
	S	ITTAS basin limit
tania		

THE IULLEMEDEN, TAOUDENI-TANEZROUFT TRANSBOUNDARY BASIN REGION

Cloud of dust just before the rains in Baleyara, Niger



The Iullemeden and Taoudeni-Tanezrouft sedimentary basins extend over a total area of approx. 2.5 million km2.

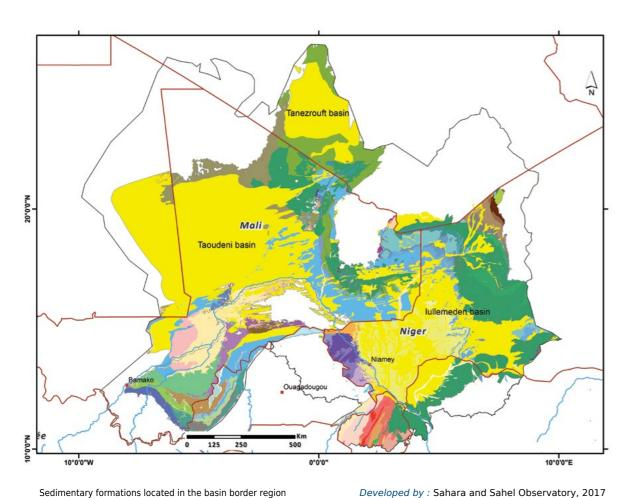
The area is in geological and hydrogeological continuity and together form a single set of several groundwaters located in geological formations dating back to the period between the Palaeozoic to the Quaternary eras (Fig.2).

The groundwater resources included in this Atlas are those of the Continental Intercalary

(CI) dated to the Upper Cretaceous and the Continental Terminal (CT) dated to the period between the Tertiary to the Quaternary eras.

The main watercourse of the Niger River crosses the ITTAS over nearly 2,480 km: 1,700 km are in Mali (forming a flood plain called the Inner Delta), 540 km in Niger, 140 km in Benin (frontier with Niger) and about 100 km in Nigeria (crossing the Sokoto basin).

Figure 2 The Iullemeden, Taoudeni-Tanezrouft aquifer system, 2013



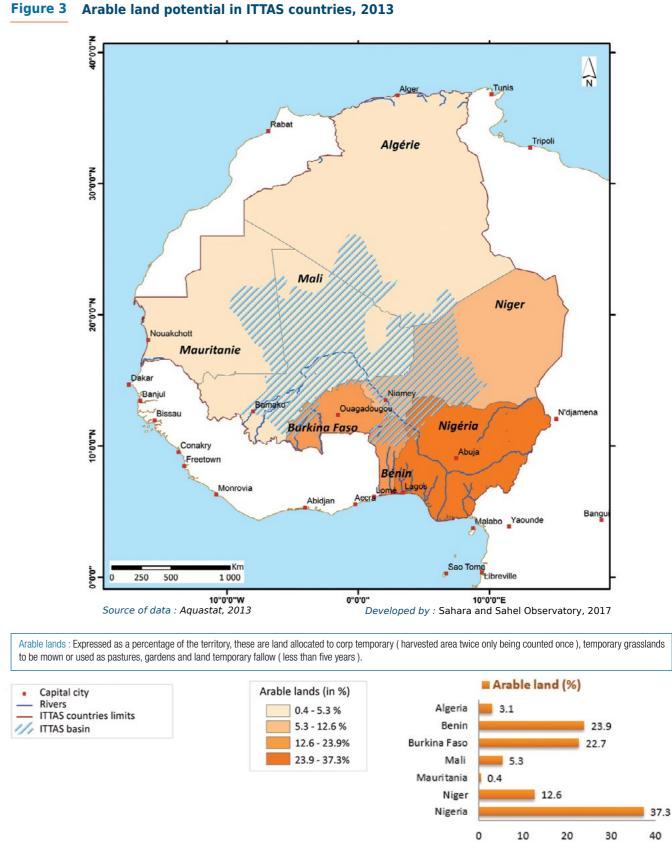
12

Sedimentary formations located in the basin border region

Dark brown: Palaeozoic Blue and green: Mesozoic Light brown: Tertiary Yellow: Ouaternary



The ITTAS countries have an abundance of agricultural lands. Rainfed cropping is predominant, except in the southern part of Algeria. The potential arable land is estimated



at more than 137 million hectares, (AQUASTAT, 2015) (Fig. 3). The total area presently cultivated is around 46 million hectares (ECA, 2012).



THE CHALLENGES TO WATER RESOURCES



The Niger River, Niamey

MOBILIZATION OF RENEWABLE WATER RESOURCES

16

The comparative analysis of current pressures on renewable water resources shows that current water abstraction in North Africa is close to the overall potential for renewable resources. This makes recourse to fairly renewable, even fossil,

water resources and to non-conventional waters almost inevitable.

On the contrary, water withdrawal in West and East Africa is insignificant compared to the regions' considerable potential of renewable water resources (Table 1).

Table 1 : Current pressures on the renewable water resources in the OSS zone of action

Current processor on renewable water recourses		Africa sub-region		
Current pressures on renewable water resources	North	West	East	
Renewable water resources (km ³ /yr)	98	387	273	
Current abstractions (km ³ /yr)	92	13	40	
Average exploitation index (%)	93	3	15	

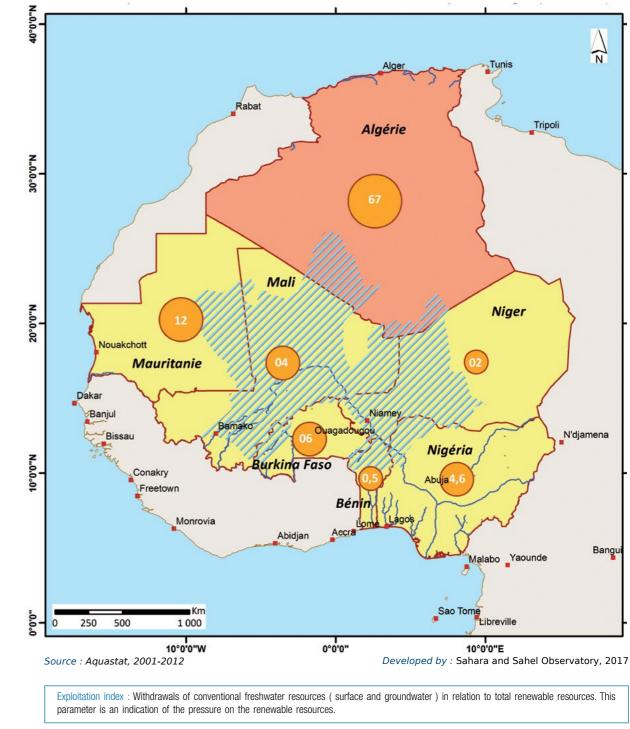
Source : FAO, Aquastat, 2012-2013

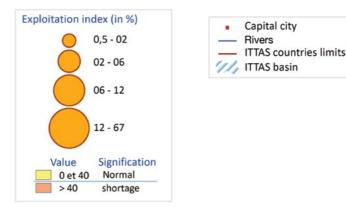
Pressures on groundwaters characterize the exploitation index of the renewable resources. This index has been calculated for the three African sub-regions: North, West and East Africa (Fig.4).

The very low exploitation index for West and East Africa raises the issue of the countries' capacity to access the considerable renewable resources in these two sub-regions. Actually, the fact that abstraction rates are low in West and East Africa does not mean that the water needs have been satisfied, but rather that there is insufficient access to drinking water. This is true for both the urban and rural populations in these countries.



Figure 4 Exploitation index for renewable water resources 2001-2012 (in %)





Algeria	67
Benin	0.5
Burkina Faso	6
Mali	4
Mauritania	12
Niger	2
Nigeria	4.6



A traditional well in Niger

ACCESS TO DRINKING WATER

2015 was a crucial year worldwide and especially for Africa. It marked the final assessment of the fulfilment of the Millennium Development Goals (MDGs), and most notably Goal 7 whose Target 7.C aims to "halve, by 2015, the proportion of the population without sustainable access to safe drinking water and basic sanitation".

The 2015 progress report on the MDGs in Africa, published in 2015, highlights that access to drinking water has improved, but essentially in urban areas, and in certain countries there is still a major difference between access to drinking water in the urban and the rural areas.

Access to safe drinking water for the seven ITTAS countries exceeds 80% in the urban area (110 million persons out of 140 million) (Fig.5).

Between 50% and 80% of the rural population has access to safe drinking water, depending

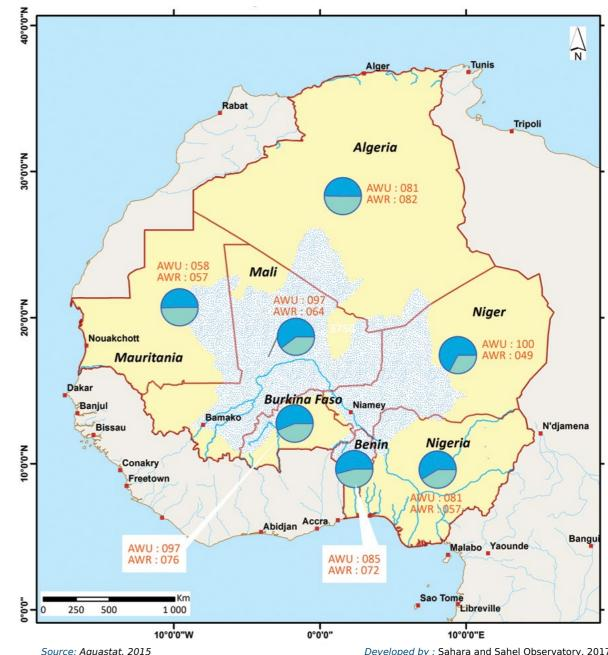
on the country, i.e. between 77 and 125 million persons for the entire basin (Fig.5).

The major challenge is to increase access to safe water in rural areas where the average daily per capita need is approx. 30 liters/day.

Access to safe drinking water is defined on the basis of the proportion of the population that is supplied with or has "reasonable access" to adequate amounts of safe drinking water.

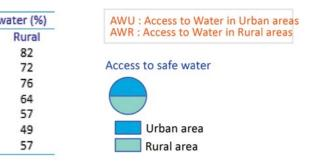
The amount of water required to cover the metabolic, hygienic and domestic needs is estimated at a minimum of 20 liters/day per capita. "Reasonable access" to water means that safe drinking water is available at less than fifteen minutes walking distance, or less than 1000 meters away (Source WHO).

Figure 5 Access to safe drinking water in rural and urban areas (%), 2015



Access to safe water: It is the share of the population that is Served or having reasonable access to a sufficient volume of drinking water. Volume of water needed to cover the metabolic, hygienic and domestic needs is estimated at 20 liters of drinking water per day and per person at least. « Reasonable access» to Water Supplies Drinking Water Available Less than 15 minutes walk or less than 1000 meters (Source: WHO).

Capital city	Access to	drinking w
Rivers		Urban
ITTAS countries limits	Algeria	81
	Benin	85
ITTAS basin	Burkina Faso	97
	Mali	97
	Mauritania	58
	Niger	100
	Nigeria	81



Developed by : Sahara and Sahel Observatory, 2017

RISK OF GROUNDWATER QUALITY DEGRADATION

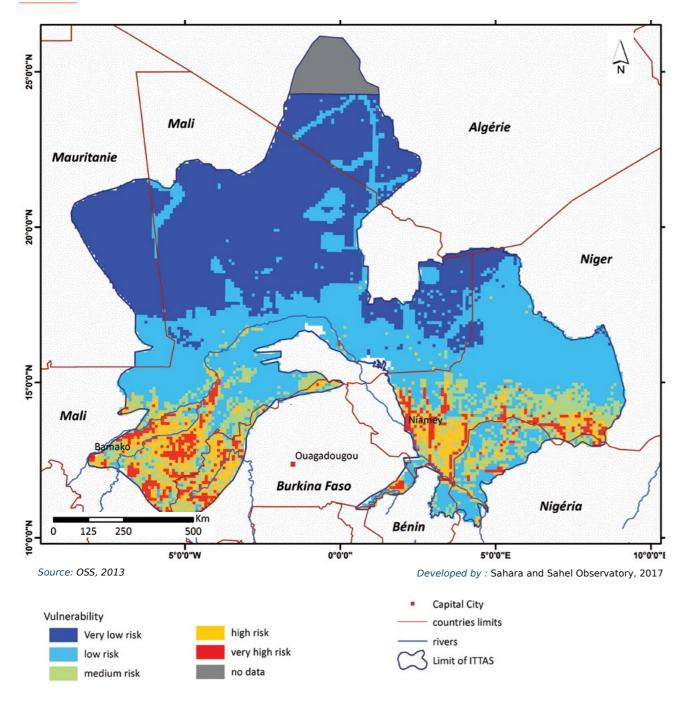
20

The quality of the groundwater resources of the Iullemeden, Taoudeni-Tanezrouft Aquifer System is being jeopardized, mainly by anthropogenic activity such as, industry, mining, and agriculture, especially irrigated agriculture along the Niger River and its Inner Delta, where large quantities

of fertilizers and crop protection products are used.

The greatest risk of groundwater pollution is in the southern, more populated basin area (Fig.6).

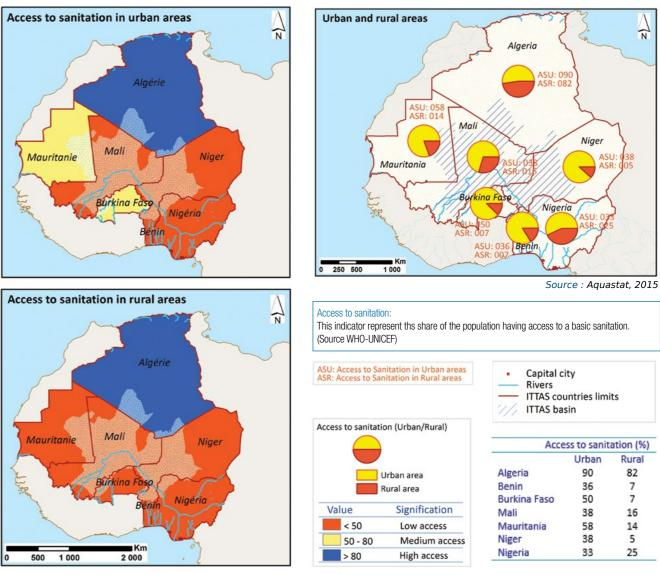
Figure 6 Groundwater pollution risk due to human activity, 2013



ACCESS TO SANITATION FACILITIES

Neither the urban nor the rural areas of the seven countries have adequate access to basic sanitation facilities (Fig.7).

Figure 7 Access to a sanitation system in urban and rural areas, at the country level, 2015



Developed by : Sahara and Sahel Observatory, 2017

Given the sub-region's rapid population growth rate (100% increase between now to 2030), access to sanitation will be a major challenge in the next few years. This mainly involves SDG 6.2 : « by 2030, achieve access to adequate and

ess to San	nitation in Urban areas litation in Rural areas	Capital c Rivers ITTAS col ITTAS ba	untries limi	ts
sanitatio	on (Urban/Rural)			-
$ \longrightarrow $		ACCE	ess to sanit Urban	Rural
	Jrban area	Algeria	90	82
	Rural area	Benin	36	7
		Burkina Faso	50	7
	Signification	Mali	38	16
50	Low access	Mauritania	58	14
- 80	Medium access	Niger	38	5
	High access	Nigeria	33	25

equitable sanitation and hygiene for all, and end open defecation, paying special attention to the needs of women and girls and those in vulnerable situations ».

GROUNDWATER : WHICH OPPORTUNITIES ?

III IIII

1

24

Africa has an abundance of transboundary surface and ground water resources. Out of the world's 200 major transboundary river basins and lakes, about 80 are in Africa and include 55 major transboundary basins shared by two or more countries. Out of the world's 608 major transboundary aquifers, 83 are in Africa and are shared by two or more countries.

Several hydrogeological studies conducted on the Iullemeden, Taoudeni-Tanezrouft Aquifer Basin have contributed to the identification of sectors with a high groundwater exploitation potential.



Water-efficient irrigation system in the Sahel

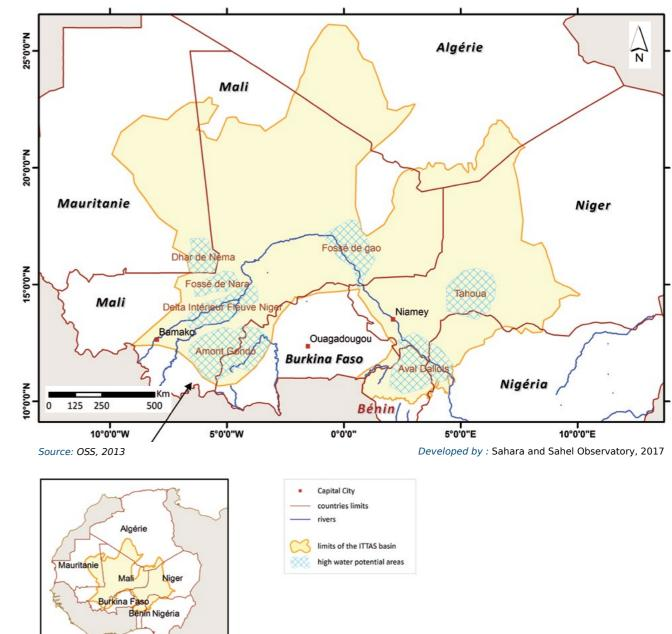
AREAS OF HIGH POTENTIAL

Several phenomena explain the high groundwater potential in certain parts of the basin (OSS, 2017) (Fig.8) :

- Either a connection between Ground and Surface waters, which ensures a regular supply of the basin, even at periods of rainwater deficit due to climate change. These renewable **resources** are located in the following sectors:
 - ▶ The Inner Delta of the Niger River in Mali ;
 - The downstream sector of the dallols in Niger and Nigeria ;
 - > The Mouhoun basin upstream of the Gondo plain in Burkina Faso ;
 - > The Gao Graben in Mali and Niger.

- Or the high thickness and permeability of the aquifer formations, which make it possible to withdraw large volumes of **barely renewable** groundwater from the water catchment infrastructure. This mainly concerns:
 - > The Tahoua sector in Niger ;
 - > The South Sector of "Dhar de Nema" in Mauritania ;
 - ▶ The Nara Graben in Mali.

Figure 8 Areas with identified high groundwater potential, 2013





Hippopotamus pond in Bala - Satiri, Burkina Faso

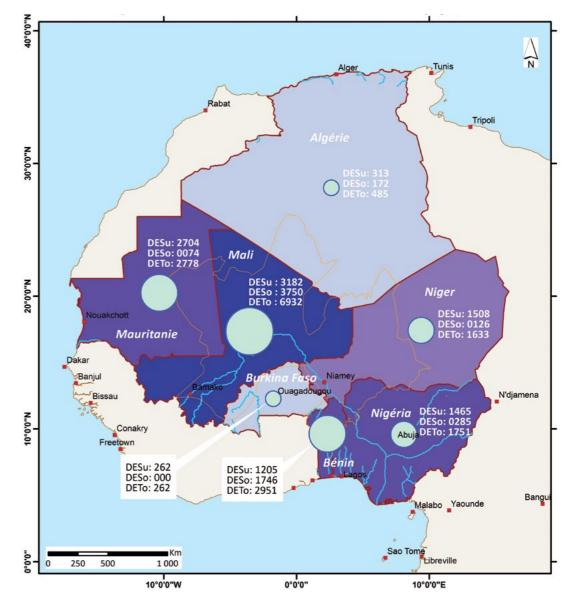


Water availability is an indicator expressed in m3/inhab/yr calculated by dividing average renewable natural freshwater resources by a territory's population at a specific date.

Water availability compared to total renewable resources

Water availability calculations highlight the water shortage in Algeria and Burkina Faso with less than 1000 m3/inhab/yr, and a vulnerable situation in Niger (Fig.9). The other countries can be considered as enjoying a water security or "comfort" status.

Figure 9 Renewable Water Availability (m³/inhab/yr), 2014

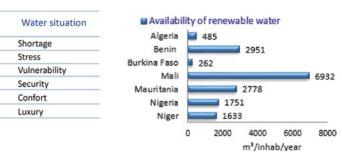


Source of data : National multi-sectorial studies : Benin, Burkina Faso, Nigeria, Niger, Mali, 2004 ; Atlas of water resources-Mauritania, 2011 ; Scientific article - DEMMAK A., 2012: Monitoring Evaluation of Water in North Africa, National report; population data : AQUASTAT, 2014.

Water availability : Expressed in m3/in hab/year, it is the ratio of average renewable natural water resources of good quality on the population of the territory on a specified date (Source : FAO-Aquastat).



Developed by : Sahara and Sahel Observatory, 2017

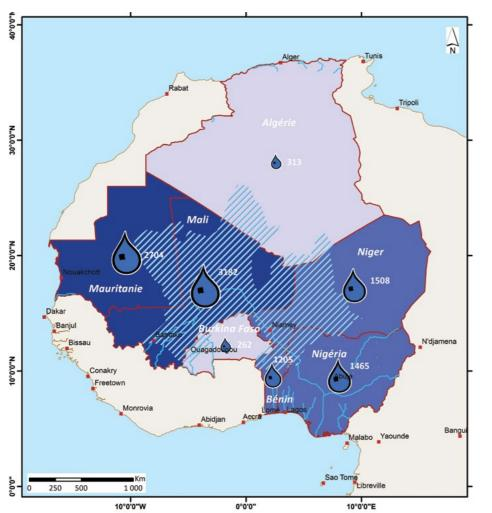


Surface water availability

The map on surface water availability (Fig.10) shows that Mali and Mauritania enjoy water comfort. Despite the important water resources from watershed of the Niger River and Chad

Lake watershed, Niger and Nigeria are both vulnerable. Algeria and Burkina Faso suffer from a water shortage.

Figure 10 Surface Water Availability (m³/inhab/yr), 2014



Source of data : National multi-sectorial studies : Benin, Burkina Faso, Nigeria, Niger, Mali, 2004 ; Atlas of water resources-Mauritania, 2011 ; Scientific article - DEMMAK A., 2012: Monitoring Evaluation of Water in North Africa, National report ; population data : AQUASTAT, 2014.

Developed by : Sahara and Sahel Observatory, 2017

Water availability : Expressed in m³/in hab/year, it is the ratio of average renewable natural water resources of good quality on the population of the territory on a specified date (Source : FAO-Aquastat).

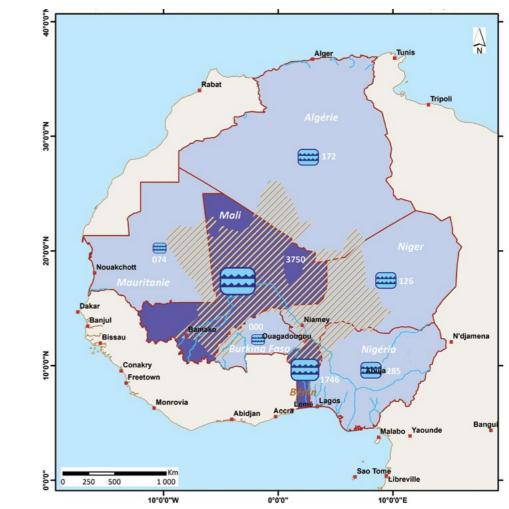


Availability of renewable groundwater resources

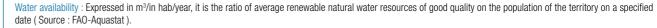
Based on this indicator, all of the ITTAS groundwater resources of the lullemeden, countries, except Benin and Mali, apparently Taoudeni-Tanezrouft Aquifer System, Chad suffer from water stress or water shortage Lake, and the Senegal-Mauritanian Aquifer (Fig.11), despite the considerable renewable System.

Figure 11 Groundwater Availability (m³/inhab/yr), 2014

The water availability indicator does not include fossil groundwaters.



Source of data : National multi-sectorial studies : Benin, Burkina Faso, Nigeria, Niger, Mali, 2004 ; Atlas of water resources-Mauritania, 2011 ; Scientific article - DEMMAK A., 2012: Monitoring Evaluation of Water in North Africa, National report ; population data : AQUASTAT, 2014.





28

Developed by : Sahara and Sahel Observatory, 2017

Renewable water and fossil water availability

In terms of fossil water, all the countries, except Benin and Burkina Faso, are considered to be in a water comfort situation (*Fig. 12*).

30

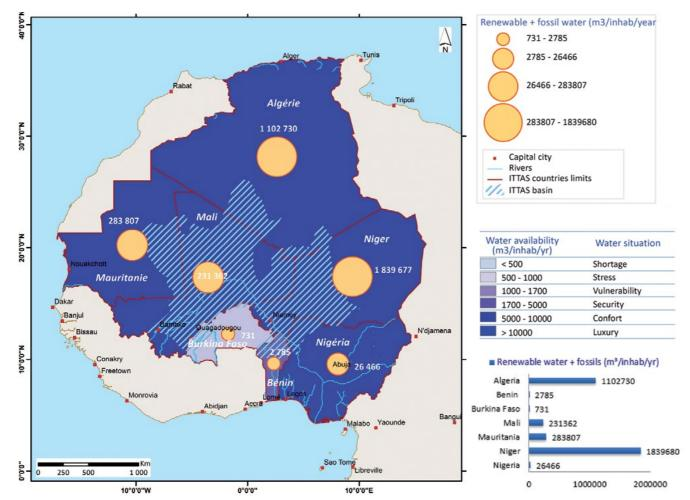


Figure 12 Fossil water and renewable water availability (m³/inhab/yr), 2014

Source of data : National multi-sectorial studies : Benin, Burkina Faso, Nigeria, Niger, Mali, 2004 ; Atlas of water resources-Mauritania,2011 ; Scientific article - DEMMAK A., 2012: Monitoring Evaluation of Water in North Africa, National report ; population data : AQUASTAT, 2014.

Developed by : Sahara and Sahel Observatory, 2017

Water availability : Expressed in m³/in hab/year, it is the ratio of average renewable natural water resources of good quality on the population of the territory on a specified date (Source : FAO-Aquastat).

Barely renewable or fossil water are not well exploited as drinking water because of the high cost of boreholes due to the depth of aquifers, high recurrent expenses, etc.

On the other hand, these resources are often used for agriculture and industrial development, which can cause local environmental and health problems. In Algeria, the use of fossil waters essentially for irrigated agriculture leads to overexploitation of Saharan aquifers and environmental degradation (soil salinization, etc).

In Niger, the use of fossil water mainly for Uranium mining activities in the Northern part of Niger, has led to water quality degradation which in turn has impaired human health.



GROUNDWATER QUALITY GLOBALLY GOOD

32

The Groundwater of the Continental Intercalary, Continental Terminal and the porous media aquifers related to them are generally of a good physico-chemical quality (*Fig.13*).

This is mainly due to the continental and sandstone nature of the reservoirs. The low

solubility of the rocks silica ensures low mineralisation, despite the many factors that contribute to the dissolution of materials: high evaporation, high temperature, and long periods with little recharge by rainwater.

N..0.022 Algérie Mali Mauritanie • 20°0'0"N Niger 15°0'0"N Mali Burkina Faso Ouagadougou Nigéria Bénir 0 137.5 275 550 10°0'0"W 5°0'0"W 0°0'0" 5°0'0"E 10°0'0"E

Source : 2010 national data (focal points, national structures, and national consultants) .

Developed by : Sahara and Sahel Observatory, 2017





Agroforestry in Bala – Satiri, Burkina Faso

RENEWABLE WATER RESOURCES PROTECTED AGAINST CLIMATE VARIABILITY

The water level decrease due to climate stress and the increase in water exploitation are issues of high priority water resources managers and decision-makers.

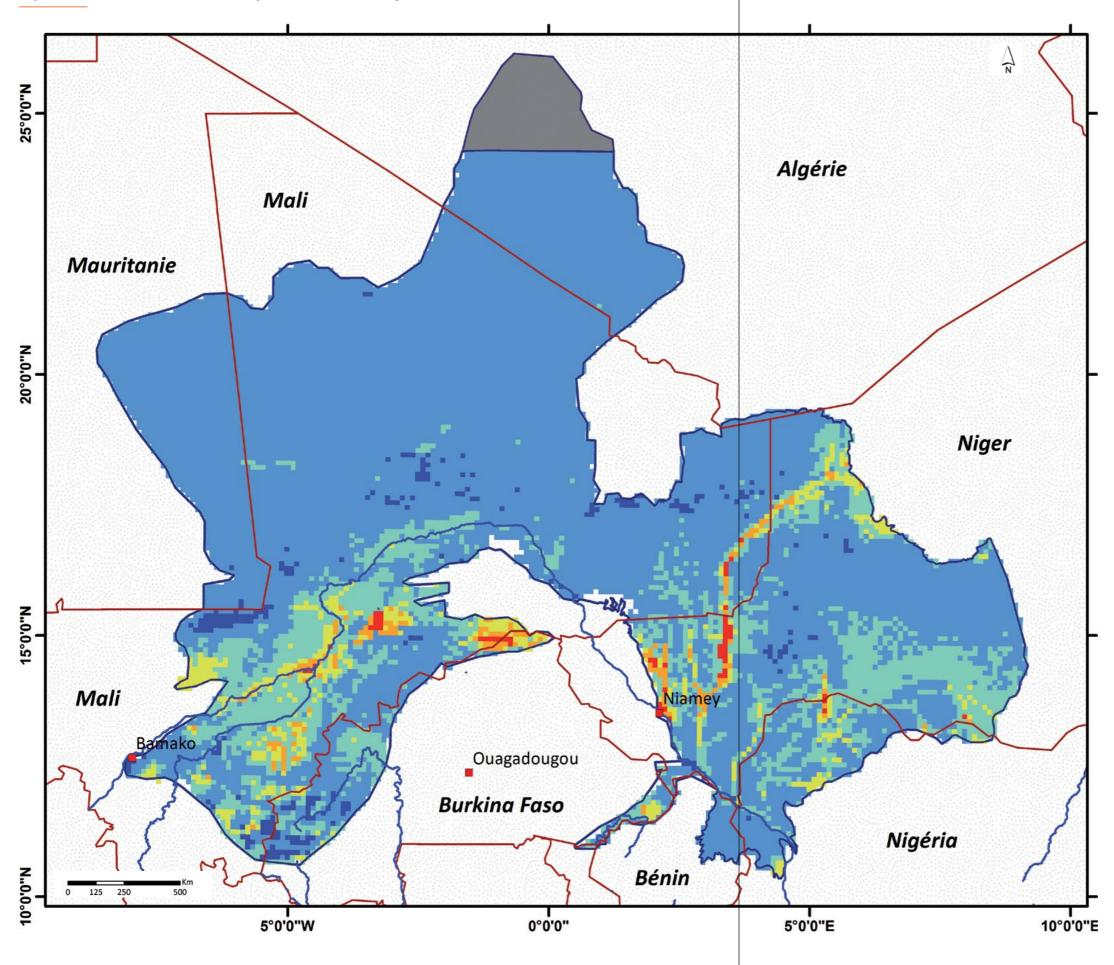
This trend has been mapped to highlight the "vulnerable" and "risk" zones where climate change can bring about fast and significant decreases in groundwater levels.

Figure 13 Groundwater salinity (mg/l), 2010

These zones require considerably more monitoring and knowledge development.

Generally, **more than 80% of the lullemeden**, **Taoudeni-Tanezrouft** Aquifer System **remains 'very little to little' vulnerable** to the decrease of the piezometric levels (*Fig.14*). The North sector is rather well "protected" against this vulnerability as the aquifers are deep lying and the sector is lightly populated.





34

	Capital city
-	countries' limits
	Rivers
\square	Limit of ITTAS
Vulnera	bility
	Very little vulnerable
	little vulnerable
	vulnerable
	moderately vulnerable
	strongly vulnerable
	very strongly vulnerable
19 - 19 - 19 - 19 - 19 - 19 - 19 - 19 -	no Data

Source : OSS, 2013 Developed by : Sahara and Sahel Observatory, 2017

Mathematical models were developed, inter alia, to estimate the impact of drought on aquifer recharge, taking into account the increased water demand caused by population growth.

Simulations show that the lowering of water tables due to severe droughts and population growth amount to only a few additional meters compared to normal years.

Simulations have also shown that the recharge from one very rainy year can compensate for several consecutive years of drops in water table levels due to low recharge.

The groundwater resources of the lullemeden, Taoudeni-Tanezrouft Aquifer System are an abundant, but lightly exploited resource that is rather well protected against climate variation, and therefore serves as a "buffer" vis-à-vis the surface waters, and an alternative in case of extreme water shortage.

SUSTAINABLE MANAGEMEN OF THE REGION'S WATER RESOURCES



The ITTAS aquifer basin has considerable underexpoited potential for groundwaters and agriculture yet at the same time certain populations suffer from food and water insecurity due to insufficient access to drinking water. These populations are the first to suffer from the recurrent impacts of climate change.

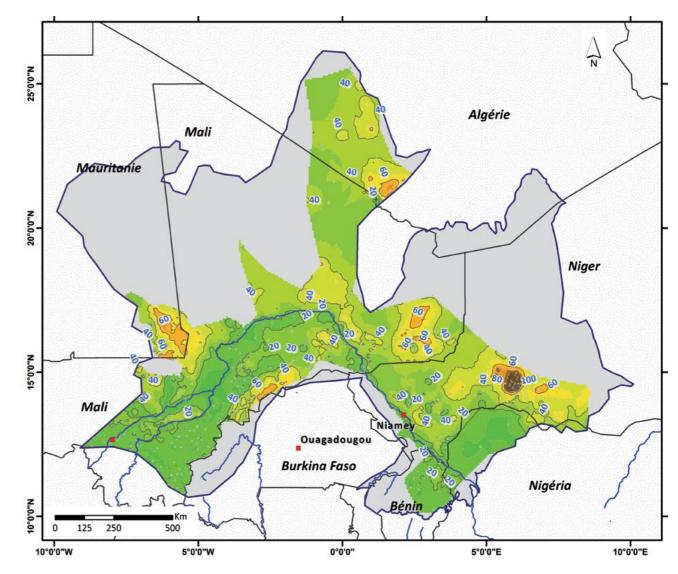
The groundwater resources of these high

potential zones, which represent a vital source of water for the communities around the basin, could also constitute an economically viable source of water for the other populations living far from the outflows of the Niger River. In this situation, water transfers from the high potential zones would be one of the best solutions to the water shortage (Fig. 15).

WATER-ENERGY INTERACTION

The maps of water levels compared to soil levels (Fig. 16) provide useful information for decisionmakers and managers in their analyses of costs

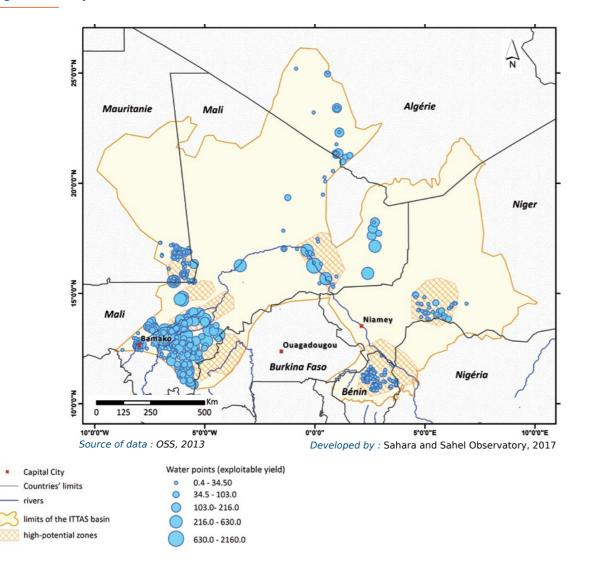
Figure 16 Static level of the groundwater with respect to the soil level, 2010



Source: 2010 national data: (focal points, national structures, and national consultants)



Figure 15 Exploitable flows (m³/h), 2010



38

The water points are mainly concentrated in the **high-potential zones**, which confirms their value as a source of drinking water.

Fulfilling the water requirements of communities (mainly rural), agriculture, and industry should be part of a regional master plan for water resources distribution for the whole region. The plan should take account of the water transfer issue and the actions set out in the Action Plan for the Development of the Niger Basin Authority.

and types of energy (thermal, photovoltaic solar, eolian) for supplying drinking water to the people.

Developed by : Sahara and Sahel Observatory, 2017

The Iullemeden, Taoudeni-Tanezrouft basin has a considerable solar and wind energy potential (Table 2). In the zones where the aquifer level is not deep, pumping by solar energy is an efficient way to develop irrigated agriculture during the dry seasons. The drip irrigation technique could also contribute to significantly improving the Basin's agricultural sector.

Table 2 : Solar and wind energy potential

	Sunshine (kWh/m²/vr)	Wind speed (m/s)
Algeria	2650	2 - 6
Benin	1800 - 2200	3 - 5
Burkina Faso	2000	2 - 5
Mali	1800 - 2550	4,5 - 6,5
Mauritania	2 000 - 2 300	Max 9
Niger	1800 - 2550	Aver 5
Nigeria	800 - 1800	4 - 5

40



A cloud of dust just before the rains



Traditional wells



High waters on the Niger River



Off-season crops

AFRICAN NATIONS COMMITMENTS

For Africa, and more precisely for the seven countries sharing the Iullemeden, Taoudeni-Tanezrouft Aquifer System, challenges are being met with the following commitments:

- is an equitable and sustainable use and management of water resources for poverty alleviation, socio-economic development, regional cooperation, and the environment ». African States have committed to addressing the continent's major challenges to sustainable water resources management and to finding solutions to the competing demands for basic water supply, sanitation, food security, economic development and the environment.
- at the 50th anniversary of the African Union on 25 May 2013 in Addis Ababa (Ethiopia). Countries have committed to the road map for the next fifty years in order to accelerate actions in several fields, including natural resources development.

Sustainable Development Goals (SDGs). On 25 September

> 2015 the United Nations adopted a new agenda entitled "Transforming our world: the 2030 Agenda for Sustainable Development". This agenda includes 17 goals divided into 169 targets to be achieved by 2030.

to mitigate the effects of climate change and implement rigorous adaptation measures. Water is strongly brought up in four priority themes: agriculture, risk management (meteorological and hydrological variability), integrated water resources management, and access to drinking water.

▶ The Africa Water Vision for 2025 « an Africa where there

Agenda 2063 adopted by the Heads of State and Governments

The Paris Climate Agreement : This agreement entered > into force in November 2016 and commits its signatories



42

AfDB, 2010. Agriculture Sector Strategy. 2010 - 2014.

ECA, **2012**. Harnessing agricultural potential for growth and development in West Africa.

ECA, AU, AfDB and UNDP, 2015. MDG Report 2015: lessons learned in implementing the MDGs

FAO, AQUASTAT. http://www.fao.org/nr/water/aquastat/main/indexfra.stm

IGRAC, 2014. Transboundary aquifers of the world 2014, JPEG. http://www.un-igrac.org/ublications/329

Subsol, S., Sarr, B. and Bilgo, A. 2015. Les techniques innovantes d'agriculture intelligente face au climat au Sahel. CILSS.

Williams, T. O., Mul, M., Cofie, O., Kinyang, J., Zougmoré, R., Wamukoya, G., Mary Nyasimi, M., Mapfumo, P., Speranza, C. I., Amwata, D., Frid-Nielsen, S., Partey, S., Girvetz, E., Rosenstock, T. and Campbell, B. 2015. L'Agriculture Intelligente face au Climat dans le Contexte Africain. AfDB. 32 pages.

UNECA, 2000. *Transboundary River/Lake Basin Water Development in Africa: Prospects, Problems, and Achievements. ECA/RCID/052/00, December 2000.*

OSS PUBLICATIONS

OSS, 2017. Hydroclimatologie et impacts du changement climatique sur les aquifères (GICRESAIT) [Synthèse Hydroclimatologie changement climatique]/ OSS. _ OSS : Tunis, 2017. - xxpp.

OSS, 2017. Hydrogéologie (GICRESAIT) [Synthèse Hydrogéologie]/ OSS. OSS : Tunis, 2017. - xxpp.

OSS, 2017. Modélisation hydrogéologique (GICRESAIT) **[Modélisation]**/ OSS. OSS : Tunis, 2017. - xxpp.

OSS, 2017. Synthèse finale (GICRESAIT) **[Synthèse finale]**/ OSS. _ OSS : Tunis, 2017. - xxpp.

OSS, 2014. Gestion Intégrée et Concertée des Ressources en Eau des Systèmes Aquifères d'Iullemeden, de Taoudéni-Tanezrouft et du Fleuve Niger (GICRESAIT) **[Plaidoyer]**/ OSS. _ OSS : Tunis, 2014. - 16pp.

OSS, 2014. Gestion Intégrée et Concertée des Ressources en Eau des Systèmes Aquifères d'Iullemeden, de Taoudéni-Tanezrouft et du Fleuve Niger (GICRESAIT) **[CD ROM Interactif]**/ OSS. _ OSS: Tunis, 2014. OSS, 2013. Gestion Intégrée et Concertée des Ressources en Eau des Systèmes Aquifères d'Iullemeden, de Taoudéni-Tanezrouft et du Fleuve Niger (GICRESAIT). **Rapport Base de données** OSS: Tunis, 2012. _ OSS. _ 43p.

OSS, 2012. Gestion Intégrée et Concertée des Ressources en Eau des Systèmes Aquifères d'Iullemeden, de Taoudéni-Tanezrouft et du Fleuve Niger (GICRESAIT). **Rapport Télédétection**\OSS : Tunis, 2012. _ OSS. _ 36p.

OSS, 2012. Gestion Intégrée et Concertée des Ressources en Eau des Systèmes Aquifères d'Iullemeden, de Taoudéni-Tanezrouft et du Fleuve Niger (GICRESAIT). **Rapport Hydrogéologie**\OSS : Tunis, 2012. OSS. 86p.

OSS, 2012. Gestion Intégrée et Concertée des Ressources en Eau des Systèmes Aquifères d'Iullemeden, de Taoudéni-Tanezrouft et du Fleuve Niger (GICRESAIT). **Changement Climatique en Afrique de l'Ouest et Conséquences sur les eaux souterraines**\OSS : Tunis, 2012. _ OSS. _ 41p. OSS, 2012. Gestion Intégrée et Concertée des Ressources en Eau des Systèmes Aquifères d'Iullemeden, de Taoudéni-Tanezrouft et du Fleuve Niger (GICRESAIT). **Rapport de synthèse hydro**climatologique\OSS : Tunis, 2012. OSS. 25p.

OSS, 2012. Gestion Intégrée et Concertée des Ressources en Eau des Systèmes Aquifères d'Iullemeden, de Taoudéni-Tanezrouft et du Fleuve Niger (GICRESAIT). **Rapport de synthèse Socio**économique\OSS : Tunis, 2012. OSS. 53p.

OSS, 2012. Gestion Intégrée et Concertée des Ressources en Eau des Systèmes Aquifères d'Iullemeden, de Taoudéni-Tanezrouft et du Fleuve Niger (GICRESAIT). **Rapport de synthèse Nigéria** OSS : Tunis, 2012. _ OSS. _ 46p.

OSS, 2012. Gestion Intégrée et Concertée des Ressources en Eau des Systèmes Aquifères d'Iullemeden, de Taoudéni-Tanezrouft et du Fleuve Niger (GICRESAIT). **Rapport de synthèse Niger**\ OSS : Tunis, 2012. OSS. 76p.

OSS, 2012. Gestion Intégrée et Concertée des Ressources en Eau des Systèmes Aquifères d'Iullemeden, de Taoudéni-Tanezrouft et du Fleuve Niger (GICRESAIT). **Rapport de synthèse Mauritanie**\OSS : Tunis, 2012. _ OSS. _ 61p.

OSS, 2012. Gestion Intégrée et Concertée des Ressources en Eau des Systèmes Aquifères d'Iullemeden, de Taoudéni-Tanezrouft et du Fleuve Niger (GICRESAIT). **Rapport de synthèse Mali** OSS: Tunis, 2012. _ OSS. _ 98p.

OSS, 2012. Gestion Intégrée et Concertée des Ressources en Eau des Systèmes Aquifères d'Iullemeden, de Taoudéni-Tanezrouft et du Fleuve Niger (GICRESAIT). **Rapport de synthèse Burkina Faso**\OSS : Tunis, 2012. _ OSS. _ 57p.

OSS, 2012. Gestion Intégrée et Concertée des Ressources en Eau des Systèmes Aquifères d'Iullemeden, de Taoudéni-Tanezrouft et du Fleuve Niger (GICRESAIT). **Rapport de synthèse Bénin** OSS : Tunis, 2012. _ OSS. _ 38p.

OSS, 2012. Gestion Intégrée et Concertée des Ressources en Eau des Systèmes Aquifères d'Iullemeden, de Taoudéni-Tanezrouft et du Fleuve Niger (GICRESAIT). **Rapport de synthèse Algérie** OSS : Tunis, 2012. _OSS._ 59p. OSS, 2012. Gestion Intégrée et Concertée des Ressources en Eau des Systèmes Aquifères d'Iullemeden, de Taoudéni-Tanezrouft et du Fleuve Niger (GICRESAIT). **Rapport phase de démarrage** OSS : Tunis, 2012. _ OSS. _ 78p.

OSS, 2011. Système Aquifère d'Iullemeden : analyse diagnostique transfrontalière. Tome I OSS. _ OSS : Tunis, 2011. _ 112p. ; 21cm. _ ISBN : 978-9973-856-41-8

OSS, 2011. **Système Aquifère d'Iullemeden : Base de données commune. Tome II**\OSS._Tunis, 2011. _ 98p. ; 21cm. _ **ISBN** : 978-9973-856-42-5

OSS, 2011. **Système Aquifère d'Iullemeden : Modèle hydrogéologique. Tome III** \ OSS. _ OSS : Tunis, 2011. _ 90p. _ 21 cm. _ **ISBN** : 978-9973-856-43-2

OSS, 2011.SystèmeAquifèred'Iullemeden:Gestionparticipativedesrisquestransfrontaliers.Tome IV \ OSS. _ OSS : Tunis,2011. _ 54p. . _ 21 cm. _ ISBN : 978-9973-856-44-9

OSS, 2011. Système Aquifère d'Iullemeden : Suivi-évaluation des aquifères transfrontaliers. Tome V\ OSS. _ OSS : Tunis, 2011. _ 46p. _ 21 cm. _ ISBN : 978-9973-856-45-6

OSS, 2011. Système Aquifère d'Iullemeden : Éléments de politique pour la réduction des risques transfrontaliers\OSS._OSS:Tunis, 2011._ 57p. ._15x21 cm._ISBN : 978-9973-856-46-3

OSS, 2011. Système Aquifère d'Iullemeden : Approche de l'ADT/Pas du FEM appliquée au SAI\ OSS. _ OSS : Tunis, 2011. _ 45p. . _ 15x21 cm. _ ISBN : 978-9973-856-47-0

OSS, 2011. Système Aquifère d'Iullemeden: Cadre de Concertation pour la gestion du risque transfrontalier\ OSS. _ OSS : Tunis, 2011._ 40p. . _ 21x15 cm. _ ISBN : 978-9973-856-48-7

OSS, 2008. Système aquifère d'Iullemeden (Mali, Niger, Nigéria) : gestion concertée des ressources en eau partagées d'un aquifère transfrontalier sahélien\ OSS. _ Collection Synthèse n° 2. _ OSS : Tunis, 2008. _ 33 pp. _ ISBN : 978-9973-856-28-9 44

ABBREVIATIONS AND ACRONYMS

- AfDB African Development Bank
- AU African Union
- AWF African Water Facility
- CI Continental Intercalary
- CILSS Permanent Interstates Committee for Drought Control in the Sahel
- **COP** Conference of Parties
- CT Continental Terminal
- ECA Economic Commission for Africa
- FAO Food and Agricultural Organization of the United Nations
- FFEM Fonds Français pour l'Environnement Mondial
- **GHG** Greenhouse Gas
- **GICRESAIT** Joint and Integrated Water Resources Management of the Iullemeden, Taoudeni-Tanezrouft Aquifer Systems and the Niger River
- IAS Iullemeden, Aquifer-System
- IGRAC International Groundwater Resources Assessments Center
- **INDCs** Intended Nationally Determined Contributions
- ITTAS Iullemeden, Taoudeni-Tanezrouft Aquifer System
- **MDGs** Millennium Development Goals
- **OSS** Sahara and Sahel Observatory
- **SDGs** Sustainable Development Goals
- TAS Taoudeni/Tanezrouft Aquifer System
- **UNDP** United Nations Development Programme
- **UNECA** United Nations Economic Commission for Africa
- WHO World Health Organization



Water efficient irrigation system in the Sahel



Photo credit : all the photos Lilia Benzid@oss, except p16 and 40 (In the bottom left-side), Sanoussi Rabe

March 2017

This Atlas is meant to be used by decision-makers, development partners and the general public.

The purpose of the Atlas, containing some 30 maps and graphs derived from an OSS regional study on the lullemeden, Taoudeni-Tanezrouft Aquifer System, is to provide information on the availability and use of water resources in this region of seven countries (Algeria, Benin, Burkina Faso, Mali, Mauritania, Niger, Nigeria).

The Atlas also offers the reader illustrations concerning water and the strategic role it plays in transboundary cooperation, food security, health, and socio-economic development to help cope with global changes.

Contact



Boulevard du Leader Yasser Arafat BP31 Tunis Carthage - 1080 Tunisia **T**: (+216) 71 206 633/634 **F**: (+216) 71 206 636 **Email:** boc@oss.org.tn www.oss-online.org

twitter.com/oss_commsfacebook.com/osscommunity

ISBN: 978-9938-933-03-1 March 2017





